

## Why Create a TIP?


- Required by law (RCW 35.77.010)
- Coordinated planning
- Required for state and federal grants
- Improved transparency and accountability





# **2021-2026 TIP – Highlights**

- COVID-19; I-976 impacts
- Key projects (funded, partially funded, ongoing)
- Arterial map update






Vancouver Public Works
PO Box 1995
Vancouver, WA 98668-1995
www.cityofvancouver.us/StreetsTIP

### **2021-2026 TIP – Key Projects**

### **Funded Projects**

- Capacity
  - SE 1st Street, 164th Avenue to 177th Avenue
- Traffic
  - Columbia/13<sup>th</sup> Street Signal\*
- Multimodal
  - Transportation System Plan (TSP) update\*
  - Devine Sidewalk Project, Mill Plain to 18<sup>th</sup> Street
  - MacArthur/Mill Plain multimodal improvements





<sup>\*</sup> Deferred until 2021 due to COVID-19 impacts

## **2021-2026 TIP – Key Projects**

### Partially-funded Projects (Design and/or ROW only)

### Capacity

- 137<sup>th</sup> Avenue, 49<sup>th</sup> Street to Fourth Plain
- Jefferson Street, Evergreen to Mill Plain
- 18th Street, 97th Avenue to 107th Avenue
- SE 1<sup>st</sup> Street, 177<sup>th</sup> Avenue to 192<sup>nd</sup> Avenue

#### Multimodal

- Evergreen Highway Pathway Multiple Phases
- NE 68<sup>th</sup> Street Sidewalks
- Westside Bike Mobility






### **2021-2026 TIP – Key Projects**

### Programs with Reduced Funding:

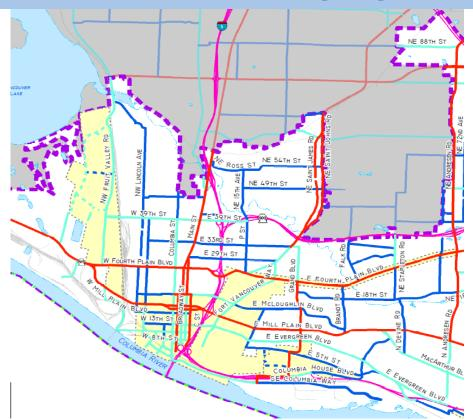
- Neighborhood Traffic Management Program (\$170,000/yr)\*
- Multimodal Safety and Accessibility Program (\$0/yr)
- Traffic Signal and Lighting Sustainability (\$215,000/yr)\*
- Pavement Reconstruction Program (\$0/yr)
- Sidewalk Management Program (\$250,000/yr)





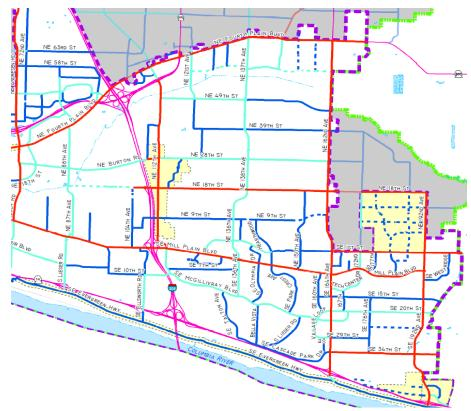


# 2021-2026 TIP - Arterial Map Updates (West)





# 2021-2026 TIP - Arterial Map Updates (East)





## **Public Outreach/Next Steps**

- Planning Commission sent electronic copy May 12, 2020
- Neighborhood Traffic Safety Alliance sent electronic copy May 12, 2020
- Joint Workshop of City Council/Transportation Benefit District (TBD) –
   June 1, 2020
- City Council Public Hearing June 15, 2020
- TIP & Searchable TIP map on City's website: <u>www.cityofvancouver.us/TIP</u>
- Other City Communications (e.g., Vancouver Connects, Office of Neighborhoods)





# CITY HAT

- Chris Malone -- PW Finance & Asset Management Manager
- Webpage: www.cityofvancouver.us/tip
- Webpage: www.cityofvancouver.us/betterstreets

